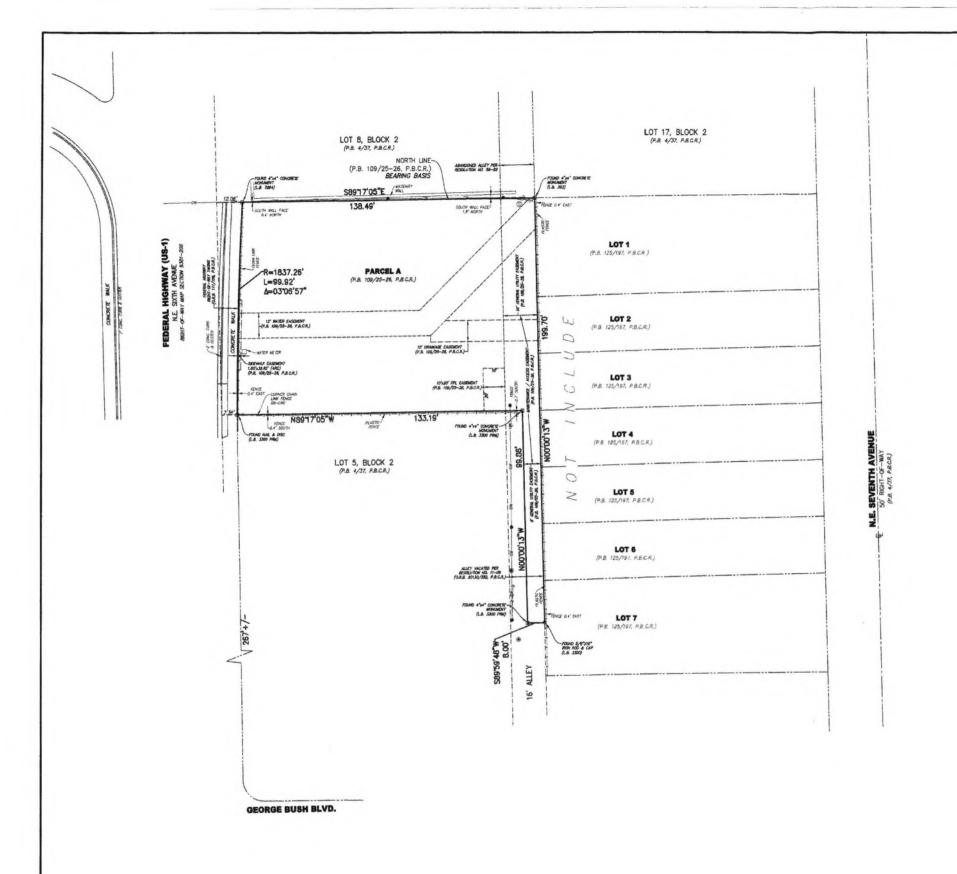


USI - NE 6TH AVE







LE	GEND
	CLEAN OUT
-	GUY ANCHOR
	- OVERHEAD WIRES
6	SANITARY MANHOLE
	WOOD LIGHT POLE
	WOOD UTILITY POLE

SURVEYOR'S REPORT:

- Reproductions of this Sketch are not valid without the signature and the original raised seal of a Florida Licensed Surveyor and Mopper. Additions or deletions to this survey mop or report by other than the signing party is prohibited without written consent

- Reproductions of this Sketch are not valid without the signature and the original raised seal of a Florida Licensed Surveyor and Mapper. Additions or deletions to this survey map or report by other than the signing party; is prohibited without written consent of the signing party;
 No Title Opinion or Abstract to the subject property has been provided. It is possible that there are Deeds, Easements, or other instruments (recorded or unrecorded) which may affect the subject property. No search of the Public Records has been made by the Surveyor.
 The land description shown hereon was[prepared by the surveyor.
 No underground improvements were located.
 Bearings, distances and/or angles shown hereon are in accord with the plat and/or deed of record and agree with the survey measurements, unless otherwise noted. Bearings are based on the north line of said Plat having a bearing of S891705°C.
 Symbols shown hereon and in the legand may have been enlarged for clarity. These symbols have been plotted at the center of the field location and may not represent the actual shape or size of the feature.
 The property described hereon lies within Flood Zone X, as shown on the Federal Emergency Management Agency (FEMA) Flood insurance Rate Map (RRM). Community Number 125102 0977 F, dated 10/05/2017.
 This map is Intended to be displayed at a scale of 1:204′ (1" = 20").
 Abbreviation Legend: Q = Centerline; Δ = Central Angles; CONC, = Concrete; F.B. = Field Book; FPL = Florida Power & Light Company, L = Arc Length; L.B. = Licensed Business; OR.B. = Official Records Book; OW = Overhead Wires; P.B. = Plat Book; P.B.C.F. = Plat Book; P.B.C.F. = Radius.

LAND DESCRIPTION:

Parcel 'A', ATLANTICA DELRAY PLAT, according to the Plat thereof as recorded in Plat Book 109, Pages 25 through 26, of the Public Records of Palm Beach County, Florida.

Sold lands lying in the City of Delray Beach, Palm Beach County, Florida and containing 14,708 square feet, more or less.

CERTIFICATION:

| HEREBY CERTIFY that the attached Boundary Survey of the hereon described property is true and correct to the best of my knowledge and belief as surveyed in the field under my direction. | FURTHER CERTIFY that this Boundary Survey meets the Standards of Practice set forth in Chapter 53–17, Florida Administrative Code, pursuant to Chapter 472, Florida Satistites.

JOHN T. DUUGAN, P.L.S.
Florida Registration No. 4409
AVROM & ASSOCIATES, INC.
L.B. No. 3300



AVIROM & ASSOCIATES, INC. SURVEYING & MAPPING 50 S.W. 2nd AVENUE, SUITE 102 BOCA RATON, FLORIDA 33432 (561) 392-2594 / www.AVIROMSURVEY.com © 2019 AVIROM & ASSOCIATES, INC. ell rights reserved. This sketch is the property of AVIROM & ASSOCIATES, INC. and should not be reproduced or copied without written permission.


REVISIONS	DATE	F.B. / PG.	BY	CKD	REVISIONS	DATE	F.B. / PG.	BY	CKD
		-		-					
	-	-	+	-				-	-
				1					
		-	-	-					
		-	+				-	+	-
	-	-	-	-				-	-
			1					-	
			1	_			-	+	+

BOUNDARY SURVEY PARCEL'A' ATLANTICA DELRAY PLAT

(P.B. 109, PGS, 25-26, P.B.C.R.) CITY OF DELRAY BEACH PALM BEACH COUNTY, FLORIDA

JOB#:	7721-9
SCALE:	1" = 20"
DATE:	09/24/2019
BY:	W.R.E.
CHECKED:	J.T.D.
F.B. SKET	CH PG.
SHEET:	1 OF 1



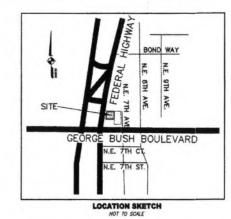


USI - NE 6TH AVE









LEGE	ND
	CLEAN OUT
-	GUY ANCHOR
	OVERHEAD WIRES
9	SANITARY MANHOLE
	WOOD LIGHT POLE
	WOOD UTILITY POLE

SURVEYOR'S REPORT:

- Reproductions of this Sketch are not valid without the signature and the original raised seal of a Florida Licensed Surveyor and Mapper. Additions or deletions to this survey map or report by other than the signing party is prohibited without written consent

- Reproductions of this Sketch are not valid without the signature and the original raised seal of a Florida Licensed Surveyor and Mapper. Additions or deletions to this survey map or report by other than the signing party.
 No Title Opinion or Abstract to the subject property has been provided. It is possible that there are Deeds, Easements, or other instruments (recorded or unrecorded) which may affect the subject property. No search of the Public Records has been made by the Surveyor.
 The lond description shown hereon was[prepared by the surveyor.
 No underground improvements were located.
 Bearings, distances and/or angles shown hereon are in accord with the plat and/or deed of record and agree with the survey measurements, unless otherwise noted. Bearings are based on the north line of solid Plot having a bearing of S891705°E.
 Symbols shown hereon and in the legand may have been enlarged for clarity. These symbols have been plotted at the center of the field location and may not represent the actual snape or size of the feature.
 The property described hereon lies within Flood Zone X, as shown on the Federal Emergency Management Agency (FEMA) Flood insurance Rate Map (FIRM). Community Number 125102 0977 F, dated 10/05/2017.
 Abbreviation Legend: [©]£ Centerline; Δ = Central Angle;; CONC. = Concrete; F.B. = Field Book; FPL = Florida Power & Light Company, L. = Arc Length; L.B. = Licensed Business; O.R.B. = Official Records Book; OW = Overhead Wires; P.B. = Plat Book; P.B.C.R. = Plat Beach County Records; PG. = Page; P.L.S. = Professional Land Surveyor; PRM = Permanent Reference Monument; R = Radius.

LAND DESCRIPTION:

Parcel 'A', ATLANTICA DELRAY PLAT, according to the Plat thereof as recorded in Plat Book 109, Pages 25 through 26, of the Public Records of Palm Beach County, Florida.

Soid lands lying in the City of Delray Beach, Palm Beach County, Florida and containing 14,708 square feet, more or less.

CERTIFICATION:

I HEREBY CERTIFY that the attached Boundary Survey of the hereon described property is true and correct to the best of my knowledge and belief as surveyed in the field under my direction. I FURTHER CERTIFY that this Boundary Survey meets the Standards of Proctice set forth in Chapter 5J-17, Florida Administrative Code, pursuant to Chapter 472, Florida Statutes.

JOHN T. DOOGAN, P.L.S. Florida Registration No. 4409 AVROM & ASSOCIATES, INC.



AVIROM & ASSOCIATES, INC. SURVEYING & MAPPING 50 S.W. 2nd AVENUE SUITE 102

BOCA RATON. FLORIDA 33432 (561) 392-2594 / www.AVIROMSURVEY.com © 2019 AVIROM & ASSOCIATES, INC. all rights reserved. This sketch is the property of AVIROM & ASSOCIATES, INC. and should not be reproduced or copied without written permission.

REVISIONS	DATE	F.B. / PG.	BY	CKD	REVISIONS	DATE	F.B. / PG.	BY	CKD
			-	-					
	-	-	-	-			_	-	-
			-						
	_	-		-					
								1	
									-
	-						-	-	-
		7000							-

BOUNDARY SURVEY PARCEL 'A' ATLANTICA DELRAY PLAT

(P.B. 109, PGS. 25-26, P.B.C.R.) CITY OF DELRAY BEACH PALM BEACH COUNTY, FLORIDA

	JOB#:	7721-9				
	SCALE:	1" = 20"				
	DATE:	09/24/2019				
	BY:	W.R.E.				
	CHECKED:	J.T.D.				
	F.B. SKETCH PG.					
	SHEET:	1 OF 1				
•						

